

Baker City Hall


What happened? The Baker City Historic District, 42 years later. Baker City, Oregon Baker Historic District Baker, Baker County, Oregon

3 of 30 DEC 1 4 1978

Baker City Hall (1903) 1655 First St.

Elisabeth W. Potter photo, 1970

JUL 1 8 1978



Heilner House

What happened? The Baker City Historic District, 42 years later. Baker City, Oregon Baker Historic District Baker, Baker County, Oregon 8 of 30

DEC 1 4 1978

Heilner (Sigismund A) House 1839 Second St. (1887) Ken Hobson photo 1978

JUL 1 8 1978

State His. Pres. Office



Baker Historic District Baker, Baker County, Oregon 7 of 30


DEC 1 1 1978

Baker County Courthouse (1906-Third & Court St. 1908) Elis. W. Potter photo, 1970 JUL 1 8 1978

State His. Preserv. Office Salem, Oregon 97310

mmense 07 11 2020

Baker County Courthouse





Wisdom House

What happened? The Baker City Historic District, 42 years later. Baker City, Oregon Baker Historic District Baker, Baker County, Oregon

9 of 30 JUL 1 8 1978

Wisdom (John W.) House (1878) 2035 Second St.

Ken Hobson photo, 1978

DEC 1 4 1978

State His. Pres. Office



This building has been demolished. The site is now an empty lot.

Rand Building

What happened? The Baker City Historic District, 42 years later. Baker City, Oregon Baker Historic District Baker, Baker County, Oregon 14 of 30 JUL 1 8 1978

Rand Building (c. 1908) 2003 First Street Ken Hobson photo, 1978

DEC 1 4 1978



Pythian Castle

What happened? The Baker City Historic District, 42 years later. Baker City, Oregon Baker Historic District Baker, Baker County, Oregon 12 of 30 JUL 1 8 1978

Pythian Castle (1907) 2000 Washington St. Elisabeth W. Potter photo, 1970 DEC 1.4 1978

State His. Pres. Office




White Apartments

What happened? The Baker City Historic District, 42 years later. Baker City, Oregon Baker Historic District Baker, Baker County, Oregon 13 of 30 JUL 181978

White Apartments (c. 1930) 1931 First Street Ken Hobson photo, 1978

DEC 1 4 1978

State His. Pres. Office



Baker Historic District Baker, Baker County, Oregon 16 of 30 JUL 181978

White House Building (1890s) 1829 Main Street

Ken Hobson photo, 1978

DEC 1 4 1978

State His. Pres. Office

Salem, Oregon 97310

mmense 07 11 2020

White House Building





Carnegie Library

What happened? The Baker City Historic District, 42 years later. Baker City, Oregon

Carnegie Library (1909) 2020 Auburn St. Ken Hobson photo, 1978

JUL 1 8 1978



Geiser Grand Hotel

What happened? The Baker City Historic District, 42 years later. Baker City, Oregon



Baker Historic District Baker, Baker County, Oregon 6 of 30

Geiser Grand Hotel (1889) 1932 Main St. Elisabeth W. Potter photo, 1970

JUL 1 8 1978

State His. Pres. Office





Baker Furniture Co.

What happened? The Baker City Historic District, 42 years later. Baker City, Oregon Baker Historic District Baker, Baker County, Oregon 10 of 30 JUL 1 8 1978

Baker Furniture Co. (1890s) 1916 Main St. Elis. W. Potter photo, 1970

DEC 1 4 1978

State His. Pres. Office




Baker Historic District Baker, Baker County, Oregon 19 of 30

Alfred Block (1897) 1806 Main St. Ken Hobson photo, 1978 JUL 1 8 1978 DEC 1 4 1978 State His. Pres. Office Salem, Oregon 97310

mmense 07 11 2020









Baker Historic District Baker, Baker County, Oregon

17 of 30 JUL 1 8 1978

Looking west on Valley Street from Main St. Palmer Bros. Bldg, Oddfellows Lodge, Jett Bldg on left.

Elis. W. Potter photo, 1970

DEC 14 1975 State His. Preser. Office

Salem, Oregon 97310

Looking West on Valley Street



```
07 11 2020
```

Federal Post Office

What happened? The Baker City Historic District, 42 years later. Baker City, Oregon

Baker Historic District Baker, Baker County, Oregon 5 of 30 DEC 1 4 1978

Federal Post Office (1909) SE corner Main and Auburn Ken Hobson photo, 1978 JUL 1 8 1978



Baker Historic District Baker, Baker County, Oregon 2 of 30


Baker Hotel (c. 1929) 1701 Main St. Ken Hobson photo, 1978

DEC 1 1 1070

State His. Pres. Office Salem, Oregon 97310

Baker Hotel

mmense 07 11 2020




What happened? I took pictures of a random selection of the buildings used to illustrate the original historic district application. As is evident, with one exception, great care has been taken to preserve, and even in some cases, restore those buildings.

Whether it was a good thing for the community is another question. I wasn't there long enough to know anything but I will still share this impression.

Baker City is adjacent to the excellent National Oregon Trail Interpretive Center. It is also close to if not thick in the middle of the great eastern Oregon wine explosion. Similar small communities near Baker City have flourished with tourism. Baker City seems to have changed very little since 1978. It is a quiet town. The other buildings in town clearly date from the 50's and 60's. Did the community exhaust itself in achieving its historic district? Or is this community actually a better place to live than those that have been disneyfied for the tourists? Not sure.

> Mike Mense FAIA mmenseArchitect 07 15 2020

What happened? The Baker City Historic District, 42 years later. Baker City, Oregon



Baker Historic District Baker, Baker County, Oregon 1 of 30 JUL 1 8 1978

Looking north on Main St. from Place St. Multi-storied Baker Hotel on left. Ken Hobson photo, 1978

DEC 1 4 1978

State His. Pres. Office